
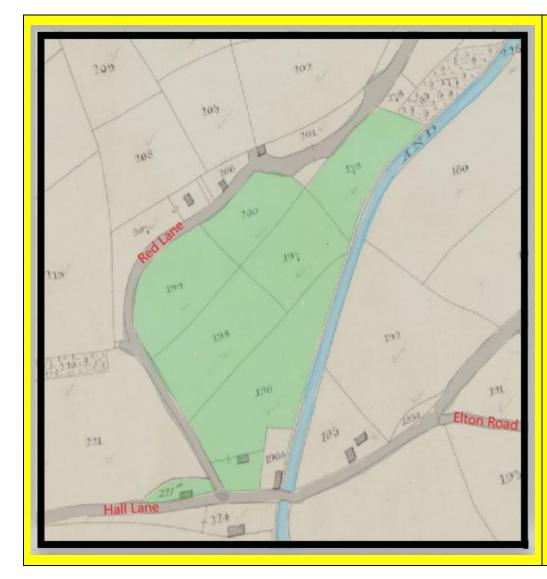
VICTORIAN HISTORY OF MOSTON



Title	Limekiln Tenement
Туре	Small Farm
Date Produced	02 July 2024
Internal Reference	E21P
1840 Owner	Lord Crewe
1840 Occupier	George Latham
Tithe Map Apportionments	240, 241, 272, 280-286
1840 Area	8.5 Acres

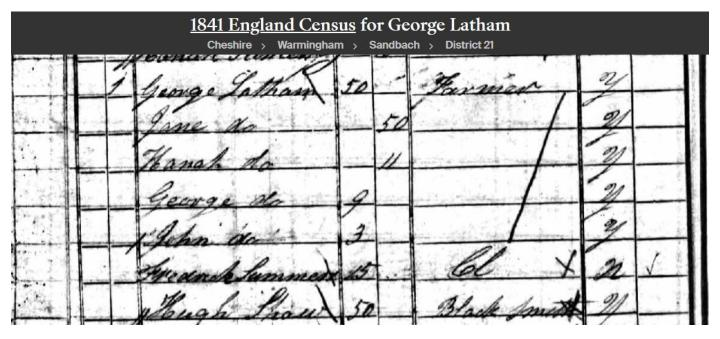




The Limekiln Tenement was the name given to the property at Rookery Bridge with land bound by the Trent and Mersey Canal and Red Lane. It is now known as Rose Cottage, Red Lane.

At the time, the property was recorded as under the occupation of George Latham though the lease was in the name of Martha Bratherton who paid an annual rent of £12 12s

George had married Martha's daughter Jane in 1829 at which time it comprised of 8 acres as opposite. The small plot to the right of the property contained a weighbridge.



National Archives - 1841 census

For the year 1842-43, a new lease was issued to George Latham on a similar basis to Martha Bratherton but on a reduced rent of £7 per year to reflect just over four acres of land which had been given up and taken on by Philip Arden of Lighfoot's Tenement on the far side of Red Lane. Presumably, he kept the land closest to his homestead.

This arrangement with Lord Crewe was on a "Rack" (annual) basis so although subject to termination or increase, George continued to pay the £7 a year until he died in 1871.

13 The Lime keln . The Sime kiln " George Satham Semement except part 3 " 2 " 38 late Martha " let to Philip ardern) Bratherton_ 1. 0. 0

Crewe Estate Accounts 1842 – Cheshire Archives DCR 59-5

Jenants Mamed Se. 17 George Latham for the Simetile Sevenent except front 1846 184

Crewe Estate Rentals 1847-1856 - Cheshire Archives DCR 59-2

	185		nsus for C	eorge Latham	
Roohery Bridg.	George Lathan	Hear X	2 42	Teamer-	Suppline State
(a) (a	Hannah Do	Dary 11	2	R. J.	Do So
- 02	Garriel Do	Clan Il	10-	Cordwaine	Binning how
a difference en alternationalistationes alternationalistationes	Ellen to	do. m	1 33	Labour	Cheshire Cottor

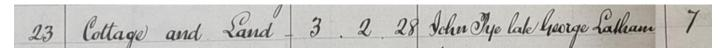
	1861 Engla Cheshire	and Census for Georg	e Latham istrict 17	
a L' A L			Farmer 0 f 4 acres	Salop Stoke
Rootury Bridge	John Pore In	in Your Apar 36	Labourer	Salop
	Margaret Pyr	tranghtis Mar 24 34	to hope	Theshire
	Alizabeth Pyc	so to	Jo	\$0

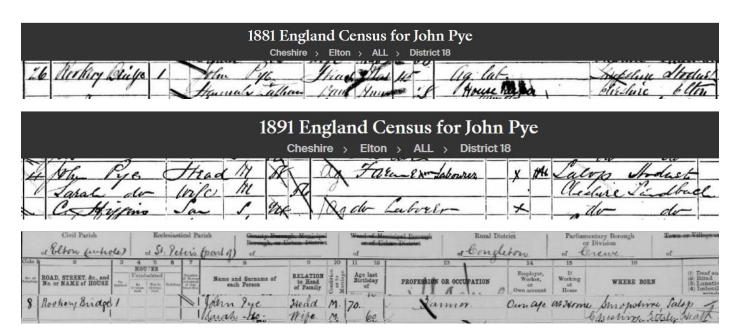
1871 England Census for George Latham Cheshire > Elton > ALL > 18

John Pyc	Head	Augu	110	Farmer of 4 acus	Spidshine Stadnet
Margaul 110	wife	here,	5	Harmer of 4 acus	Chestine houstand
Hanah 110		1.			10 Sandlace
blogebeth 10	Jaw	Aund		5	Le tolton
Surge Salham	Jat cula	. wide	R		Suppositive Hodnot

It can be seen from the census returns from 1851-1871 that the occupation of the Limekiln tenement followed a similar patten to the previous generation in that John Pye the son in law of George Latham gradually took over the farm from his in laws in the same way as George Latham did.

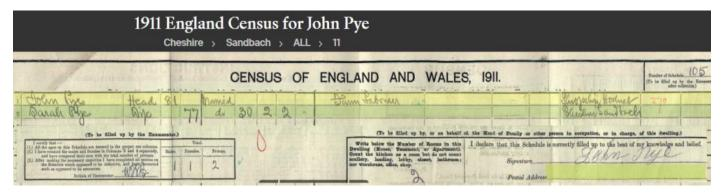
He was given a lease from Lord Crewe in 1875





National Archives – Census 1881-1891-1901

John Pye was possibly acquainted with with his father in law with both of them originating from Hodent in Shropshire. He married Margaret Latham in 1853 and remarried in 1880. He last appeared on the electors roll at Elton in 1907 then moved to 85 Elton Road, Ettiley Heath, not too far away. In the 1911 census, he was still recorded as a farm labourer, probably out of necessity.




George Latham and John Pye were perhaps inconsequential small time farmers who just got on with their lives. There was though a rather intriguing member of the family at the property until the 1880s and that was Hannah. She was probably illegiitmate and the family possibly took steps to try and conceal this position. Hannah was baptised at the Sandbach Primitive Methodist Circuit, possibly the Rookery Bridge church on the opposite side of the road?

The record shown below records her as Hannah Latham with parents George and Margaret. So who were Hannah's parents, Margaret Latham or George Latham junior. In the 1851 census she can't be found but by 1861 she is back at the property, along with Elizabeth Pye the daughter of John Pye and Margaret although her age seems to be fictional.


Ten years later she is still at the property but has now assumed the surname Pye but by 1881 she has resumed the surname Latham and recorded as the Housekeeper to John Pye.

So, quite a conundrum as to her parentage. She seems to disappear after 1881 but in the 1911 census, John Pye states he has two daughters, both living.



Sandbach Primitive Methodist Chapel Baptisms 1849

John Pye last appears on the votors roll in 1907 and the Crewe Estate records tell us that James Hodgkinson moved in from Lady Day of that year



Crewe Accounts 1907-08

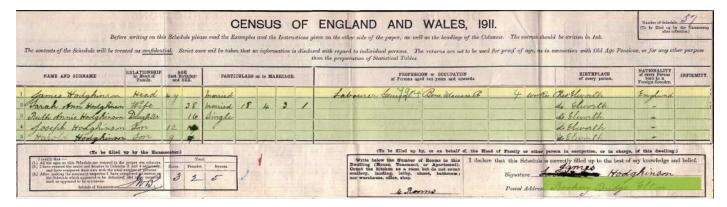
This will have been an important life move for James. James was the son of Joseph Hodgkinson (1828-1888) a boatman and native of Elton Moss who throughout the years can be found at various places up and down the Trent and Mersey Canal whilst his settled home was at one of the cottages on Elton Moss.

	lemnized at St Celer	0	in the <u>/</u> 2	mish of	Elworth	in the County of	Chester Rank or Profession of
No. When Married.	Name and Surname.	Age.	Condition.	Rank or Profession.	Residence at the Time of Marriage.	Father's Name and Surname.	Father.
32 June 7 Ja	mes Hodykinson	24	Bachelor	Latourer	Elworth &	Joseph Jorg Kinson	Boetman
32/1110 / 5	vrah ann friffin	19	Chinster		Elworth ,	silliam hiffin	Boatman
farried in the Carry	stehurch accord	ding to the	Rites and Ceremon	ies of the Establishe	d Church, after b	anns Lihun	by n
his Marriage James was solemnized	Hodyking his h conn. yriffin	man	K in the Presen		thank A. Brun	briffin_	

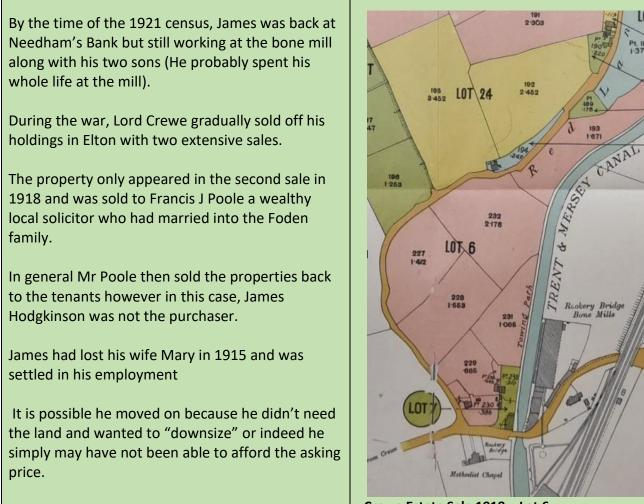
Elworth Church Marriages 1892

James (1866-1927) married Sarah Griffin, the daughter of his next door neighbour, also a boatman in 1892 and for the next fifteen years they continued to live at Needhams Bank in what was clearly a small perhaps self supporting community where the wives raised the family and the husbands were away for days, maybe even weeks at a time working the canals. In 1901, there were as many as 20 people living at Needhams Bank.

James did not follow in his fathers footsteps which would normally be the case and he took employment at Thomas Vickers's bone mill at Rookery Bridge so the move would have removed his 10 minute walk to work in the morning. By this time, it would have been quite cramped at Needham's Bank so will have been a most welcome move for James and his family to move out.



In his lease, for an annual rent of £25, James had over 9 acres of land so it is perhaps a little surprising that in the 1911 census, he was still working at the bone mill. It is unclear how he actually used the land and it was probably sublet to one of the local farms.



Crewe Estate Sale 1918 – Lot 6

LOT 21

LOT 6

Coloured Pink on Plan No. 2.

A Valuable Small Holding,

Situate at the Rookery Bridge, Elton, in the occupation of Mr. James Hodgkinson, about 2 miles from Sandbach Station.

Comprising an Area of

nearly 9 acres

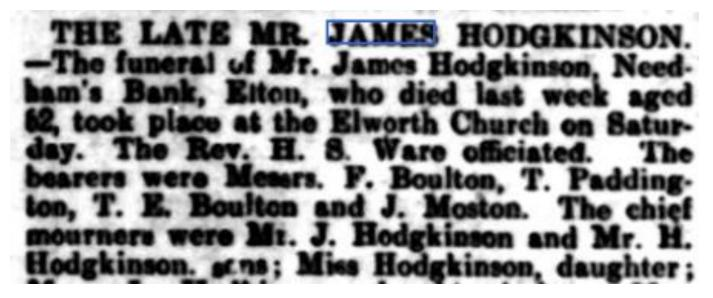
The HOUSE contains Parlour, Kitchen, Pantry and 3 Bedrooms.

The BUILDINGS consist of Shippon for 3 Cows, Barn and Pigsty.

The Greenhouses and Wooden Erections are the Property of the Tenant.

SCHEDULE.

o. on Ordnance Survey.	Description.	Acres.
Pts. 230	House, Garden, &c.	.434
231	Field.	1.065
228	do.	1.553
227 232	do. do.	$1.412 \\ 2.178$
193	do. do.	1.671
229	do.	.685
	Total Acres	8.998



Crewe Chronicle – 12th November 1927

The 1921 census tells us that the new occupier was Arnold Richardson a native of Moston who had been born to a large family at the far end of Green Lane. He had settles at Elton Moss Bridge but moved to the property at about 1920 still as a tenant of Francis Poole to take over Charles Brereton who had been a short term lessee at the property. At the time, he took on 6 acres but this was increased to 7 by the 1930s. At some time during this period, Arnold purchased the property outright from Mr Poole.

1 Amold Richardson	Head	years. months.	9/1	Cherhire Braley	Joiner 47	Out of Work	Clurch Works Sandbach
2 Laura Richardson	Wite	34	4	County Chester	Home Dulies		Attome
3 Stanley Rich ordson	Son	14 6	Th	Chertin Elworth			
4 Leslie Richardson	Son	12. Y	9/1	Chestin & lworth			

National Census 1921- Rookery Bridge

			-	-	36
198	Yes	Smallholding Rookery Bridge	1	3	20
199	**				
197			1	-	32
200			-	3	23
104		I State to	7		28
	199 197	198 " 199 " 197 "	198 " Rookery Bridge 199 " " 197 " "	198 " Rookery Bridge 1 199 " " 1 1 199 " " 1 1 197 " " 1 1	198 " Rookery Bridge 1 3 199 " " " 1 2 199 " " 1 2 199 " " 1 2 197 " " 1 2

Congleton Borough Council – Tithe Rent Charges 1936

1939 England and Wales Register for Arnold Richardson Cheshire > Congleton Rd > Lgfj										
detto	2		RICHARDSON Armold	-	M	22 mapl	84	74	Fresh Into Wagon Body Builder	
		2	RICHARDSON Laura	-	F	2.6 Luna	87	E	Unpaid tomaster Dubies	
		3	RICHARDSON, ARNOLD, LESLIE	-	M	8 mport		5	tressel everyon Frether	
303 & Cottage, Red Lacas	3		HOWARTH Showas Hentry	-	M	28 hor	15	M	all classes hills trever - Trac ham	
the state of the s		2	HOWARTH Lawinia	-	F	2nd apil	17	M	unpaid tomestic Suties	

In his youth, Arnold learnt the trade of a joiner and this skill was to eventually earn him employment at Fordon's works at Elworth, hence the move to Elton Moss Bridge. It can be seen that by 1939 he was adapting these skills as an wagon body builder whilst his younger son was also employed at the factory.

RICHARDSON Arnold of Rookery Bridge Elton Sandbach Cheshire died 3 April 1947 at The Memorial Hospital Crewe Probate Chester 17 June to Laura Alice Richardson widow. Effects £785 1s. 4d.

When Arnold died, it was his neighbour Thomas Howarth who moved to the property almost certainly on a private transaction with the estate. He had been living in the area for quite some time as his entry also shows in the 1939 register next to the Richardsons

Chronological List of Owners and Occupiers

						Years at					
Year	Source	First Name	Surname	Lived	Age	Property	Acres	Rent	Occupation	Status	Other
1840	Tithe	Hungerford	Crewe	1812-1894	28	0			Gentleman	Owner	
1840	Tithe	George	Latham	1790-1871	50	c42	8		Farmer	Tenant	Son in Law of Martha Bratherton
1841	Census	George	Latham	1790-1871	51				Farmer	Tenant	
1842	Crewe Estate	George	Latham	1790-1871	52		4	£7	Farmer	Tenant	
1851	Census	George	Latham	1790-1871	61				Farmer	Tenant	
1861	Census	George	Latham	1790-1871	71		4		Farmer	Tenant	
1871	Census	George	Latham	1790-1871	81		4		Farmer	Tenant	
1874	Crewe Estate	John	Руе	1831-1915	43	c54		£7	Farmer	Tenant	Son in Law to George Latham
1881	Census	John	Руе	1831-1915	50				Farmer	Tenant	
1886	Crewe Estate	John	Руе	1831-1915	55		8		Farmer	Tenant	
1891	Census	John	Руе	1831-1915	60				Farmer	Tenant	
1901	Census	John	Руе	1831-1915	70				Farmer	Tenant	
1907	Electors Roll	John	Руе	1831-1915	76				Farmer	Tenant	
1911	Census	James	Hodgkinson	1866-1927	45	c11			Boneworks Labourer	Tenant	
1918	Crewe Estate Sale	James	Hodgkinson	1866-1927	52		9		Boneworks Labourer	Tenant	
1918	Rates	Charles	Brereton						Farmer	Tenant	
1921	Census	Arnold	Richardson	1884-1947	37	c28			Fodens Wagon Builder	Tenant	
1936	Tithe Redemption	Arnold	Richardson	1884-1947	43		6		Fodens Wagon Builder	Owner	
1939	National Register	Arnold	Richardson	1884-1947	55		7		Fodens Wagon Builder	Owner	
1947	Probate	Arnold	Richardson	1884-1947	63				Fodens Wagon Builder	Owner	
1948	Electoral Roll	Thomas Henry	Howarth	1915-1994	33	c30	7		Motor Driver	Owner	

1840 Tithe Map Apportionments

Township 📥	Parish 🍦	Plot 🍦	Landowner(s) 🍦	Occupier(s) 🔷	Plot Name [●]	Land Use	Acres 🔷	Roods	Perches
Elton	Warmingham	179	Lord Crewe	George Latham	Nook Patch		1	0	0
Elton	Warmingham	196	Lord Crewe	George Latham	House Garden and Croft		1	3	20
Elton	Warmingham	197	Lord Crewe	George Latham			1	0	27
Elton	Warmingham	198	Lord Crewe	George Latham			1	2	6
Elton	Warmingham	199	Lord Crewe	George Latham			1	2	32
Elton	Warmingham	200	Lord Crewe	George Latham			0	3	23
Elton	Warmingham	221a	Lord Crewe	George Latham			0	0	10